



Full NPSTC Meeting | Washington, DC

Wednesday, September 28 Call In: (510) 227-1018 | Conference ID: 192 7086 Webinar Access Information : <u>https://join.me/NPSTCsupport1</u> Submit Questions Online Send email to support@npstc.org

The member organizations of the National Public Safety Telecommunications Council are grateful to the Department of Homeland Security's Science and Technology Directorate, Office for Interoperability and Compatibility (OIC) and the National Protection and Programs Directorate, Office of Emergency Communications (OEC) Points of view or opinions expressed are those of the originators and do not necessarily represent the official position or policies of the U.S. Department of Homeland Security.

Welcome and Opening



- Ralph Haller, NPSTC Chair
 - Call to Order
 - Pledge of Allegiance
- Technical Tips
 - Webinar Access Information: <u>https://join.me/NPSTCsupport1</u>
 - Online participants submit questions to <u>support@npstc.org</u>.
 Do NOT use the the join.me chat bubble, it will be displayed to all.
 - To mute your phone, press *6, NOT hold.
 - Email attendance to attend@npstc.org.

Pledge of Allegiance





NPSTC is a federation of organizations whose mission is to improve public safety communications and interoperability through collaborative leadership.

Role Call Governing Board Organizations



- □ American Association of State Highway Transportation Officials (AASHTO)
- American Radio Relay League (ARRL)
- □ Association of Fish & Wildlife Agencies (AFWA)
- □ Association of Public-Safety Communications Officials-International (APCO)
- □ Forestry Conservation Communications Association (FCCA)
- □ International Association of Chiefs of Police (IACP)
- □ International Association of Emergency Managers (IAEM)
- □ International Association of Fire Chiefs (IAFC)
- International Municipal Signal Association (IMSA)
- □ National Association of State Chief Information Officers (NASCIO)
- □ National Association of State Emergency Medical Services Officials (NASEMSO)
- National Association of State Foresters (NASF)
- National Association of State Technology Directors (NASTD)
- □ National Council of Statewide Interoperability Coordinators (NCSWIC)
- National Emergency Number Association (NENA)
- □ National Sheriff's Association (NSA)

Welcome



- Associate Organizations
 - Canadian Interoperability Technology Interest Group (CITIG)
 - Utilities Telecom Council (UTC)
- Affiliate Organizations
 - Alliance for Telecommunications Industry Solutions (ATIS)
 - Open Mobile Alliance (OMA)
 - Telecommunications Industry Association (TIA)
 - TETRA Critical Communications Association (TCCA)

Welcome



- Liaison Organizations
 - Federal Communications Commission (FCC)
 - Federal Emergency Management Agency (FEMA)
 - Federal Partnership for Interoperability Communications (FPIC)
 - National Telecommunications and Information Administration (NTIA)
 - Public Safety Communication Europe (PSCE)
 - SAFECOM Program
 - U.S. Department of Homeland Security, Office for Interoperability and Compatibility (OIC)
 - U.S. Department of Homeland Security, Office of Emergency Communications (OEC)
 - U.S. Department of Justice (US DOJ)
 - U.S. Department of the Interior (US DOI)
 - University of Melbourne Center for Disaster Management and Public Safety (CDMPS)



NPSTC

Federal Partners Update

Department of Homeland Security (DHS), Office of Emergency Communications (OEC) – Chris Essid, Deputy Director Department of Homeland Security (DHS), Office for Interoperability and Compatibility (OIC) – Sridhar Kowdley, Program Manager

The member organizations of the National Public Safety Telecommunications Council are grateful to the Department of Homeland Security's Science and Technology Directorate, Office for Interoperability and Compatibility (OIC) and the National Protection and Programs Directorate, Office of Emergency Communications (OEC) Points of view or opinions expressed are those of the originators and do not necessarily represent the official position or policies of the U.S. Department of Homeland Security.



Homeland Security

Update from the Office of Emergency Communications

National Public Safety Telecommunications Council (NPSTC) In-Person Meeting

September 28, 2016

Chris Essid Deputy Director Office of Emergency Communications

National Governors Association Policy Academy

2016 Focus: Enhancing Emergency Communications Interoperability

> Alaska, Hawaii, Illinois, Utah, and West Virginia



2006 NGA Policy Academy on Interoperability





Office of Emergency Communications

Analysis Program (ICCAP)

This summer, as part of the ICCAP program, OEC has been conducting pilot observations during planned events in urban areas:



Date	Location	Event	
9/1	Honolulu, HI	Honolulu World Conservation Congress	
9/9	Carmel, IN	BMW Golf Championship Tournament	
9/18	Los Angeles, CA	Return of the Los Angeles Rams	
9/24	Washington, DC	Opening of the African American Museum	
10/22	Austin, TX	United States Grand Prix Formula One	



Governance and Planning IPT

OEC recently launch a new Statewide Governance and Planning IPT to enhance support for states and territories through strategic planning and technical assistance.

- Leveraging feedback from SWICs and other state-based leaders
- New approach will be presented at SAFECOM/NCSWIC in-person meetings in October





Office of Emergency Communications

A New Look for GETS

2016 Government Emergency Telecommunications Service (GETS) Card

Card Front

	Telecom	vernment Emergency munications Service Emergency Communications		
John Smith Department of Defense				
After Tone	, Enter PIN:	* * * * * *		
When Pror	moted Dial:	Area Code + Number		

Card Back

	ing one	24 Hour Assistance For help or to report trouble: 1-800-818-4387 or 703-818-4387
1-800-900-4387	Sprint VolP Verizon Verizon VolP tinations (e.g., 800, 855)	Familiarization Calls Make periodic GETS and WPS test calls to: 703-818-3924
WIRELESS PRIORITY SERVIC *272 + Area Code + From a WPS-Enabled Phone www.dhs.gov/gets Warning: For Official Use Only	U.S. Government Property If found, return to: DHS (Attn: NPPD/CS&C/OEC) 245 Murray Lane SW Bidg, 410, MS 0615 Washington, DC 20598	

Distribution beginning November 1, 2016 – November 1, 2017

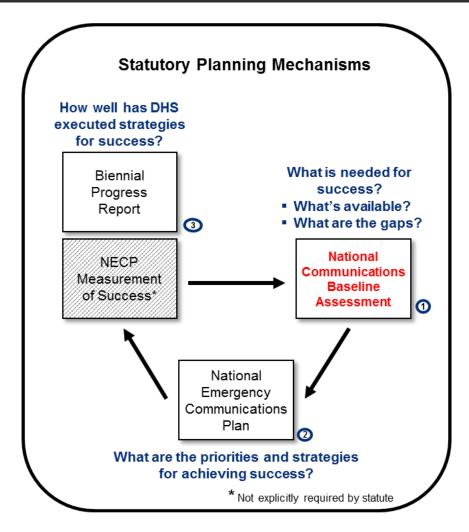


National Communications Baseline Assessment

 Goal: Conduct a national baseline assessment of the current ecosystem of communications capabilities needed and in use by emergency response providers

Objectives:

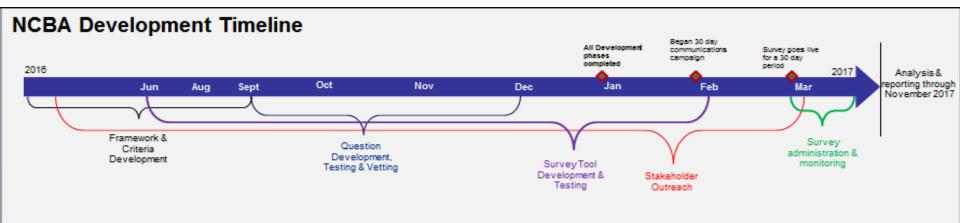
- Address "Title XVIII Emergency Communications" requirements
- Develop an improved assessment framework that allows OEC to determine the *available vs. needed* communications capabilities
- Establish a consistent, repeatable, and effective baseline assessment process to help standardize OECs national planning lifecycle





NCBA Timeline

- OEC will conduct an extensive analysis on the data collected beginning March 2017
- OEC will utilize the data and analysis from this effort to:
 - Identify areas where OEC can target resources via TA, SCIPs, SAFECOM Guidance
 - Identify capability levels and capability gaps
 - Report to Congress on what is needed





NCBA Champions Working Group

- OEC is engaging external and internal stakeholders extensively, and continues expanding its efforts:
 - OEC stood up the "NCBA Champions Working Group" to elicit stakeholder feedback and expertise on all aspects of the project
 - The NCBA Champions Working Group is comprised of POC's from the following stakeholder groups:
 - Major public safety partnerships & associations (e.g., SAFECOM, NCSWIC, Tribal Nations*, CIPAC/ESSCC, State of Washington SIEC)
- <u>Ask:</u> We need NPSTC Members to participate
 - Interested? Please email us at: <u>OEC@hq.dhs.gov</u>







Homeland Security



Office of Emergency Communications

DHS S&T First Responder Electronic Jamming Exercise

Briefing for NPSTC



Science and Technology

September 28, 2016

Sridhar Kowdley

Program Manager First Responders Group Science and Technology Directorate

Exercise Overview

- Purpose: Conduct live testing and demonstrations of first responder communications in a electronic jamming threat environment provided by White Sands Missile Range (WSMR)
- Outcomes: Understand the impact of electronic threats on first responder communications and mission operations; identify training gaps and mitigation strategies; and share lessons learned and best practices with first responders nationwide






Science and Technology

Electronic Jamming Threat

- First responders across the country face increased electronic jamming threats, notably jamming of GPS, radio and wireless systems
- Proliferation of electronic jammers can delay emergency response times, escalate hazardous situations, result in loss of life or facilitate illicit activities
- In addition to first responder threats, this exercise will address additional threats to homeland security, including:
 - Global War on Terror
 - Southern Border Protection
 - Infrastructure Protection and Security





In 2015, DHS issued a joint bulletin with the FCC capturing the impact of jamming on First Responder Communication and emergency communications.

So What did We Do?

- Coordinated with DHS OEC and DHS components to identify participants
- Worked with FCC/NIST and DHS to obtain jammers
- Contracted with AF 746 TS to conduct testing and operate jammers
- Conducted detailed planning sessions (spectrum/scenario)
- Obtained and characterized jammers
- Obtained invitational travel for state and local first responders

Exercise Resources

- Over 225 personnel participated on-site
- Over 500 personnel supported planning
- 61 organizations supported exercises
- 16 mobile command and first responder vehicles
- 70 first responder scenarios conducted
- 53 commercial and DOD jammers
- Operated over 500 square miles of desert – more than 7 times the size of Washington, D.C.





First Responder Vehicles





Science and Technology

Day 1: Jamming Critical Infrastructure

- Participants included the Department of Defense, Federal Communications Commission, Federally-Funded Research and Development Centers, and industry partners
- Tested GPS and anti-jamming GPS systems against a variety of GPS jamming threats



Day 2: Jamming UAS

- Participants included Lockheed Martin Aerospace, Stark Aerospace, AeroVironment, Air Robot, and Stanford University (not part of RAPS)
- Tested fixed and rotary wing unmanned aircraft systems (UAS) against GPS and broadband jamming to examine the effect on navigations and communications capabilities
- Stanford University tested a UAS platform that autonomously locates GPS jammers by honing in on the jammer's signal – and it was successful!
- The other four vendors tested their UAS's to locate suspects during drug smuggling and illegal immigration scenarios, assessed by officers from the U.S. Border Patrol



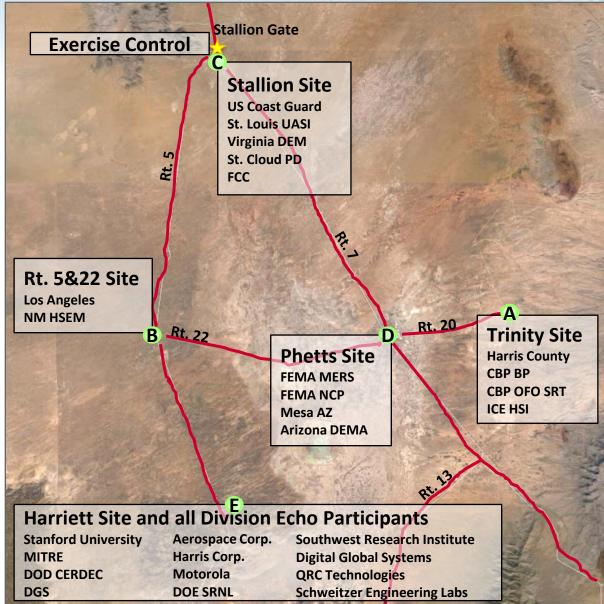


Day 3-5: Jamming First Responders

- Participants included Los Angeles County Sheriff's Department, the Harris County (TX) Fire Marshall's Office, the Mesa (AZ) Police Department, New Mexico Department of Homeland Security and Emergency Management, FEMA, ICE, CBP, USCG, and industry
- Tested first responder communications systems, including land mobile radio systems (multiple bands), Cellular, Wi-Fi, Satellite, GPS, Bluetooth, and other wireless devices (i.e. thermal imaging)
- Assessed not only how the equipment was impacted by GPS and broadband jamming, but also how well responders were able to work around the jamming to still accomplish their mission



Day 3-5: Exercise Layout At WSMR



Organization

By splitting up into four first responder divisions and one industry division, we were able to run 5 simultaneous scenarios with different jammers – more than 70 scenarios over three days

Industry Testing

Industry participants at Division Echo tested a variety of receivers, spectrum analyzers, and communications devices against the full range of jammers, and have shared their data with DHS S&T for analysis





LOS ANGELES COUNTY SHERIFF MOBILE COMMUNICATIONS UNT

AND REAL PROPERTY.

120

White and

21

LOS ANGELES COUN

69

14411.2

ENTIN


BC 48

F2581













The automation formula (from atoms hand) in the Transity Storm July (from atoms hand) in the Transity Storm July 15,1913. The Robert Oppondering (atoms in the Storm Opand Storm Oppondering (atoms in the Storm Storm Oppondering (atoms in the Storm Opsied at the Islam, New, Law beyon District Roberts of Storm Oppondering (atoms in the Roberts of Oppondering (atoms in the Rober

> INITY A SETE WEISRE WORLD'S FIRST LEAR DEVICE EAPTODED ON UNTLODED ON UNTLODED ON UNTLODED ON UNTLODED ON UNTLODED ON UNTLODED ON UNIT ON UNIT

22

10000

Initial Observations and Findings

- First Responders were all surprised at how these commercial jammers worked
- First Responders recognized that they have gaps in training, and stated they would "have to rethink their communications plans" and identify mitigation strategies
 - A representative from FLETC witnessed test and we will be discussing anti-jamming training.
 - A responder from the Arizona Department of Emergency Management and Military Affairs said that he is now "ten times more likely to recognize intentional jamming" than before the exercise
- Detailed reports and test results will be compiled from data provided by all organizations and data collected in the field
 - Reports containing vulnerabilities appropriately classified, including FOUO/LES planned for October 2016
- Responders used creative problem-solving to accomplish their mission in jamming environments



Homeland Security

Science and Technology

Acknowledgements

- This exercise would not have been possible without significant contributions from:
 - DHS Office of Emergency Communications for coordinating with State and Local participants and assisting with exercise execution
 - New Mexico Department of Homeland Security and Emergency Management for providing assets and supporting exercise execution
 - FCC and FAA for assisting in spectrum authorization and coordinating with DOD to characterize jammers
 - Air Force 746 Test Squadron and White Sands Missile Range for supporting exercise planning, providing the test environment, and supporting exercise execution including operating commercial and DOD jammers and facilitating logistics



Follow-On Exercise in 2017

- Objectives:
 - Test anti-jamming mitigation technologies in a field setting
 - Evaluate first responder jamming mitigation techniques, tactics and procedures (TTPs)
- Details:
 - Location and Date TBD
 - Looking at August-December 2017, depending on facility availability
 - Evaluating DOD and non-DOD facilities
 - Similar scope in size- 200-300 participants
 - Split into two parts a T&E event to technically evaluate the mitigation technologies and a full-scale exercise to evaluate the first responder TTPs
 - Each part will have different requirements for planning and execution
 - NUSTL will lead the T&E event with the industry participants
 - OEC and FEMA will help lead the exercise portion with first responders





Homeland Security

Science and Technology



NPSTC

Technology and Broadband Committee

Tom Sorley, Chair Andy Thiessen, Vice Chair Dr. Michael Britt, Vice Chair

The member organizations of the National Public Safety Telecommunications Council are grateful to the Department of Homeland Security's Science and Technology Directorate, Office for Interoperability and Compatibility (OIC) and the National Protection and Programs Directorate, Office of Emergency Communications (OEC) Points of view or opinions expressed are those of the originators and do not necessarily represent the official position or policies of the U.S. Department of Homeland Security.



Kim Coleman-Madsen, Chair



- Hosted several presentations on current topics.
 - NIST overview of sensors and connected systems
 - NIST Smart Cities Project
 - State Alternative Planning Approaches Panel Discussion
 - NG911 and Broadband Data





- Upcoming Presentations
 - Public Safety LTE deployment in the United Kingdom (October)





- FirstNet Agency Status Page
 - Finalizing a report that discusses public safety requirements for the NPSBN Agency Status Page.
 - High Level Features include rapid access to:
 - FirstNet network status.
 - Agency designated information and resources.
 - Incident information on active emergency events.



- What do we mean by Agency Status Page?
 - NPSTC SOR speaks to a web status page for first responder access to **network status** and **incident information**. The FirstNet RFP speaks to a home agency status page providing the same functionality.
 - The PSAC is discussing **local control** issues which may involve a web portal.
 - There are also a variety of other web portals (related to the provision of applications and other services).



- FirstNet Agency Status Page
 - Completed review of previous NPSTC requirements for a local agency controlled "landing page" for first responders:
 - 2009 NPSTC Report, "700 MHz Broadband Task Force Report"
 - 2012 NPSTC Report, "SOR for High Level Launch"
 - Reviewed the FirstNet Final RFP
 - Multiple references to "Agency Information Homepage"



- Public Safety uses for Status Page:
 - A police officer can view a list of high priority emergencies among all agencies in the area (his city, adjacent city, sheriff, and state patrol).
 - This would allow a state patrol trooper to maintain situational awareness on major incidents occurring in all jurisdictions





- Public Safety uses for Status Page:
 - A Fire engine responding mutual aid to an incident in an adjoining city (or county) can access incident information to assist their response.
 - This would include the ability to display the incident location, radio channels assigned, staging location for mutual aid units to report to, and a list of units assigned/on-scene.





- Public Safety uses for Status Page:
 - A public safety user is alerted to the presence of a major incident occurring nearby based on their GPS proximity to the event.
 - For example, a sheriff's deputy traveling through a city may pull into a gas station for coffee and be unaware that a robbery in progress has been reported at that location.





- Web Status Page:
 - The Working Group is finalizing a list of Functional Details that provide context on the operation of the status page:
 - Access based on user authentication
 - Provision of real time incident data via agency interface
 - Default landing page issues for home vs. itinerant users
 - Use of a common status page template for consistency
 - Capability for various audible and visual alerts based on message severity
 - Local control influence on what information is shared



- Web Status Page:
 - The Working Group has identified a number of issues that should be considered by FirstNet
 - Status page design to support all device types (laptop, tablet, smart phone)
 - Use by devices without keyboards
 - Translation of agency incident codes when displayed on the status page (what is a "Signal 24"?)
 - Navigation between regional and local status pages and navigation between agency specific local pages (law enforcement vs. fire)



- Web Status Page:
 - The core material in the report is consistent with prior NPSTC recommendations and with the FirstNet RFP.
 - The goal of the report is to provide additional context on the use of the status pages.
 - The report should be completed for Governing Board review in November.

NPSTC

LMR to LTE Migration Working Group

Chris Kindelspire, Chair

LMR to LTE Migration Working Group



- Studying interoperability of public safety LMR with FirstNet LTE mission critical voice.
- Created five use cases to validate existing NPSTC PTT requirements.
- Working with PSCR to better understand the technical complexity of direct mode/off network communications.
- Have identified a number of key issues.



- Unit ID and Alias
 - Reviewing LMR Unit ID and LTE Talker ID features
 - What should LTE Talker ID include?
 - Agency Name, Officer Name, CAD Unit #
 - Differentiate users accessing multiple devices (vehicle, tablet, handheld radio device)
 - Default ID for a device when a user is not signed in





- Unit ID and Alias
 - Need for nationwide standardized Unit ID structure?
 - First Responders can be out of area but need meaningful translation.
 - A state trooper radioing for local assistance.
 - Mutual aid units arriving from another state.
 - How does an LTE Unit ID appear on an LMR device?
 - LTE provides more capability than P25 ID





LMR to LTE Migration Working Group

- Emergency Button
 - How can Emergency Button alerts travel across both networks?
 - LMR user to LTE user/console
 - LTE user to LMR user/console





- SCAN
 - Examining differences in the LTE scan function.
 - LMR radios have sequential audio scan.
 - LTE has multi-audio monitor
 - "Scanning" three talk groups could result in three simultaneous audio streams coming to the device speaker.





- Off Network Communications
 - Examining differences in LTE "Direct Mode" communications.
 - 3GPP standards continue to evolve in this area.
 - Many options based on configuration of the network and configuration of user devices.



- Off Network Communications
 - Loss of FirstNet coverage
 - 3GPP standard states that a user should "automatically" move to ProSe (Direct Mode) communications.
 - Goal is to provide the first responder with continuous communications.
 - Responder can communicate with other responders who are also in Direct Mode or with responders who are still on the main FirstNet network.



- Off Network Communications
 - What is the threshold setting that detects loss of coverage?
 - Moving through a building that has poor coverage, you may be "in" and "out" of coverage every few steps.
 - Where the radio switches to direct mode, what channel is selected?
 - To a default interoperable talk-group? (common to everyone)
 - To a discipline specific talk-group? (Fire vs. Law Enforcement)
 - To an agency specific talk-group? (Orange County Fire?)



- Off Network Communications
 - When operating in direct mode, should your radio automatically switch back when network coverage is detected?
 - Can you lock your device into a specific mode?
 - A group of firefighters may be assigned direct mode for their mission, even though they are in FirstNet coverage.



- Off Network Communications
 - 3GPP Standards allow a user in direct mode to "discover" other nearby users.
 - This mode will let them know who they can communicate with.
 - Nearby users will be displayed in a list
 - similar to the list of Wi-Fi hotspots that appear on your phone.
 - <u>Who</u> should appear on the first responders list?
 - Everyone who is in range (public safety and CII users?)
 - Just users of the same discipline (firefighters vs. police officers)
 - Just users from the same agency (Orlando PD officers only)
 - <u>What</u> should appear on the list?
 - Users agency, name, CAD Unit ID
 - <u>How</u> is the list organized/sorted?




- Off Network Communications
 - 3GPP Standards speak to the ability of a first responder to communicate with public safety units on the FirstNet macro network and with off-network users in direct mode.
 - There is some level of uncertainty in how this will work.
 - Can a first responder receive a message from a user in direct mode while they are transmitting on the macro network? Or, can a first responder only hear messages from either network when they are not transmitting.



- Off Network Communications
 - The Working Group would like to thank Jeb Benson and the whole PSCR team for their assistance in navigating all of these issues.



- Working Group Name Change
 - The focus of the WG has been on interoperability issues between LMR and LTE systems, with a specific focus on voice operations.
 - There is a need for consistent messaging that LMR systems are important and need sustainment.
 - The use of the word "migration" may be viewed as indicating that public safety is moving from LMR to LTE.
 - Recommendation: Change Working Group name to "LMR LTE Integration and Interoperability".
 - Governing Board Vote needed to implement this change.



NPSTC

Break

The member organizations of the National Public Safety Telecommunications Council are grateful to the Department of Homeland Security's Science and Technology Directorate, Office for Interoperability and Compatibility (OIC) and the National Protection and Programs Directorate, Office of Emergency Communications (OEC) Points of view or opinions expressed are those of the originators and do not necessarily represent the official position or policies of the U.S. Department of Homeland Security.



Broadband Deployable Systems

Barry Luke, NPSTC Deputy Executive Director



- This is a joint U.S./Canadian working group created by NPSTC at the request of DHS S&T and Canada's Centre for Security Science.
 - Broadband deployable systems will likely be a key component in both the US FirstNet buildout and with Canada's public safety broadband network.
 - Strategies for network interoperability between the two countries are important.
- LTE Broadband Deployable Network issues for public safety, including backpack, vehicular, towed and airborne solutions.



Broadband Deployable Systems

- Broadband Deployable device form factors include:
 - Backpack deployable units
 - Vehicle based deployable systems
 - Towed/Trailer solutions
 - Airborne platform systems











- Created a series of use cases and identified needed operational capabilities and technical challenges.
 - Wildland fire is an isolated area (no network coverage)
 - Large sporting event (adding capacity)
 - Mass casualty event
 - Search and Rescue incident
 - Disaster response
 - Service continuity transition (exterior to interior)
 - Bring Your Own Coverage



- Discussed different deployable system configurations:
 - When using backhaul and connected to the macro network.
 - When disconnected from the main network.
 - When operating with more than one deployable at the scene.



- Created an Incident Commander/COML Decision Matrix.
 - Helps match the correct deployable system to the needs of the public safety mission.
 - Will a vehicle based solution be sufficient or should a COW/SOW be requested?



Created an Incident Commander/COML Decision
 Matrix

Broadband Deployable Systems
Incident Command/COML Decision Matrix
Version: 10/7/2015
This document is designed to assist an incident command or COML in selecting the proper deployable system resource.
The answers to the matrix questions below would be coupled with additional information on the incident location,
type of terrain, and other factors that would impact the use of a backpack, vehicular, towed-trailer COW/SOW, or aerial
solution.
The DS needs to support PS User Group Size "A"
(to be defined, large number of users) N=
The DS needs to support PS User Group Size "B"
(to be defined, medium number) N =
The DS needs to support PS User Group Size "C"
(to be defined, small group) N =
Expected Coverage Area:
The DS needs to support Geographic Coverage Mode "A"
(a large sized outdoor area to be defined)
The DS needs to support Geographic Coverage Mode "B"
(a medium sized out door area to be defined)
The DS needs to suport Geographic Coverage Mode "C"
(a small sized outdoor area, to be defined)
The DS needs to support Geographic Coverage Mode "D"
(coverage to include in building)



- Incident Commander/COML Decision Matrix:
 - What applications are needed.
 - What type of voice communications are needed.
 - Site access restrictions.
 - Availability of power.
 - Backhaul.



- Finalizing list of public safety requirements for broadband deployable systems.
 - Approximately 50 requirements have been identified in the following categories:
 - Administration
 - Backhaul
 - Deployment
 - Functionality
 - Handover
 - Interface
 - Security
 - Disconnected Operations



- Cross Border use of broadband deployable systems
 - Also examining feasibility of seamless operation along the U.S./Canadian border.
 - Can a U.S. wildland firefighter continue communicating if they leave FirstNet coverage and enter the coverage "bubble" of a Canadian deployable system?
- Technical and operational challenges are also being examined:
 - Are their gaps in existing 3GPP standards?
 - What security credentials are stored on a deployable system operating in disconnected mode?



 Final Report should be completed in November for Governing Board review.
 Executive Summary

Executive Summary			
Chapter 1:	Introduction		
	1.1 Purpose of the Report		
	1.2 Methodology		
Chapter 2:	Public Safety Use of Deployable Systems		
Chapter 3:	Types of Deployable Systems		
Chapter 4:	Deployment Considerations		
	4.1 Cross Border Considerations		
Chapter 5:	Role of Back Haul		
Chapter 6:	Role of Applications		
Chapter 7:	Voice Considerations		
Chapter 8:	Operations and Maintenance		
Chapter 9:	Deployable Systems Security and Assurance		
Chapter 10:	Technical Considerations and Challenges		
Chapter 11:	Operational Policy and Governance Considerations		
Chapter 12:	Conclusions		
	12.1 Recommendation		



Tom Sorley, Technology and Broadband Committee Chair



- Performing a Quality Assurance Check on a new version of the PAM Tool with new 700 MHz channels added.
- Asking industry partners to verify that their subscriber information listed in the PAM Tool is correct.





- Face to face meeting held on September 20-21, 2016 in Houston.
 - Reviewed limitations of the current spreadsheet.
 - Discussed gaps in current PAM Tool capabilities.
 - Created a vision for the future PAM Tool technology.



- Recommendations include:
 - Add Channel Names and full NIFOG channels list to each vendor tab to make use of PAM easier.
 - Deliver working PAM tool to DHS for: (11/1/2016)
 - Posting on WEB (DHS Public Safety Tools or similar site).
 - Operation & Maintenance of the PAM Tool.
 - Quality Assurance of future changes.
 - Develop an request for "Technical Bulletin" to be submitted to TIA.
 - Make mandatory PAM fields into common interchange format (12/1/2016).
 - Develop Collateral to explain/support TIA request.
 - Visual Aid to include Pre-PAM tool, PAM tool now, and future state.
 - Support letters to be submitted with TIA request.
 - Attend January TIA meeting to promote submission.



Unmanned Aircraft Systems (UAS)/Robotics

Dr. Michael Britt, Technology and Broadband Committee Chair

Unmanned Aircraft Systems (UAS) and Robotics



- Heard presentations on the following topics
 - Larimer County UAS Program (accident scene reconstruction)
 - Use of UAS for SAR Texas A&M University
 - Regulatory guidance on UAS FAA
 - Michigan State Police Aviation UAS program
 - Persistent Close Air Support, of Arizona





Unmanned Aircraft Systems (UAS) and Robotics

- Public Safety
 - Incident Management
 - Situational Awareness
 - Surveillance
 - Search and rescue
 - Firefighting and fire spotting/observation
 - Fire Investigation (aerial and infrared photography)
 - Communications augmentation
- Local Emergency Management
 - Pre and post-disaster photos
 - Search and rescue
 - Inspection of buildings and homes impacted by severe weather/earthquakes



Unmanned Aircraft Systems (USA) and Robotics

- Traffic
 - Accidents and accident recreation
 - Traffic conditions monitoring
- Infrastructure Inspection
 - Radio Tower Inspection
 - Bridges
 - Equipment parked on pipelines

Unmanned Aircraft Systems (UAS) and Robotics



- Working on three outreach documents
 - Considerations for public safety agencies when implementing a UAS program – (in progress)
 - 2. Overview of current operational uses of UAS/Robotics by Public Safety (ongoing)
 - 3. Public Safety communications aerial platforms via UAS (pending)





Paul Patrick, NPSTC Vice Chair



- Support the DHS S&T Video Quality in Public Safety (VQiPS) effort.
- Support the Video Analytics in Public Safety (VAPS) program sponsored by DHS/NIST.
 - New group with focus on public safety agency use of video analytics.



- "Policy Considerations for the use of video in Public Safety".
- Final report released by VQIPS in June.
- Available on NPSTC website.
- Provides policy topics that should be addressed by public safety agencies, including privacy, security and transparency.
- Reviews issues on sighting devices, storage, retention and release of video data.



NPSTC

Video Quality in Public Safety (VQiPS):

Policy Considerations for the Use of Video in Public Safety

First Responders Group June 2016

> Homeland Security



- Supported the Video Analytics in Public Safety (VAPS) conference sponsored by NIST.
 - Reviewing public safety agency implementation of video systems and use of analytics.
 - Conference held in June.
 - Analytics can enhance public safety response.



The First Workshop on Video Analytics in Public Safety (VAPS) June 6, 2016, 8:30am – 6:30pm, San Diego, CA



- VQIPS Annual Workshop, held in Seattle, WA on August 31 and September 1, 2016.
 - Policy round table
 - Agency use case discussions
 - Body worn camera issues
 - The role of video in an active shooter incident
 - Video on UAS platforms
 - Impact of storage, redaction and release
 - Emerging video and analytics technologies
 - Research on human behavioral analysis
- VQIPS Leadership Team developing the 2017 work plan.





3rd Generation Partnership Project (3GPP)

Andy Thiessen, Technology and Broadband Committee Vice Chair



3GPP International Standards Update

- Update on 3GPP Standards
 - Release 13
 - Release 14
 - Release 15

NPSTC

Internet of Things (IoT)

Tom Sorley



- Internet of Things (IoT)
 - In July, the Governing Board approved the creation of a Task Force to assess current IoT issues impacting public safety.
 - The Broadband Emerging Technologies Working Group has been studying various IoT initiatives.
 - The Task Force will examine the IoT ecosystem and will develop a set of recommended issues for the group to focus on.
 - The Governing Board will be asked to approve the Task Forces scope of work once identified.
 - This group will begin its work in January following the completion of Broadband Deployable Systems.





FirstNet NPSBN Development

TJ Kennedy, President Kevin McGinnis, Board Member

The member organizations of the National Public Safety Telecommunications Council are grateful to the Department of Homeland Security's Science and Technology Directorate, Office for Interoperability and Compatibility (OIC) and the National Protection and Programs Directorate, Office of Emergency Communications (OEC) Points of view or opinions expressed are those of the originators and do not necessarily represent the official position or policies of the U.S. Department of Homeland Security.



Progress Along The Strategic Roadmap

TJ Kennedy, President

September 28, 2016

Strategic Program Roadmap





FirstNet[®]



From: **RFP** Release

To: Complete Draft State Plans



* "These milestone are exclusively controlled by the respective agencies and we have provided target dates based on the best current information available to FirstNet. However, the final timing and outcomes from the relevant proceedings may materially change based on the decisions of the relevant agency,"

From: Deliver Draft State Plans

To: Initial Markets Launch



Responsibilities and Decisions

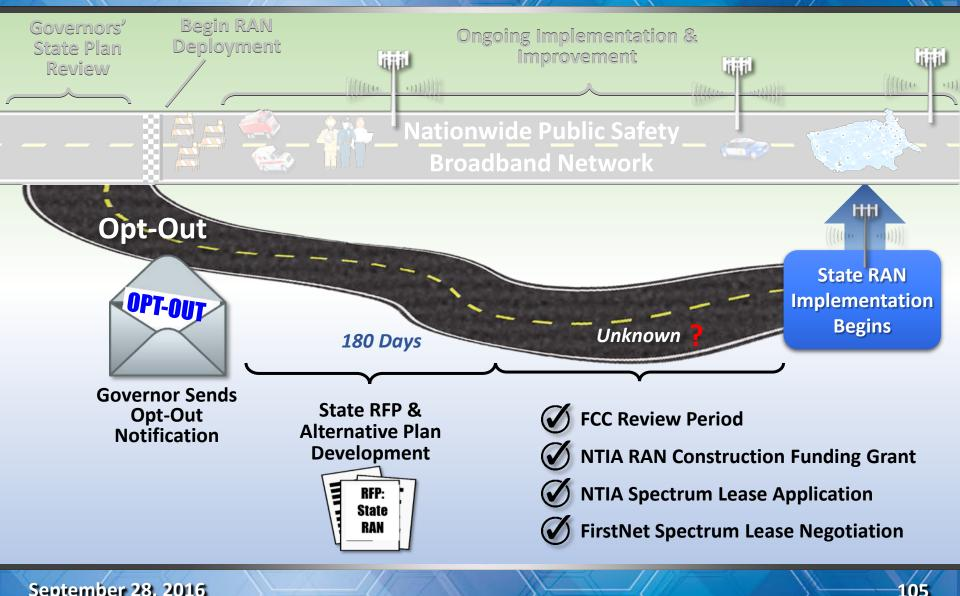


104

	Decision	Responsibility	
BAND-14 CORE	N/A	 ✓ FirstNet □ QPP □ Customer Care □ Applications 	
	Governor Decides: FirstNet Plan, or Opt-Out	FirstNet, orGovernor	
WIRELESS SERVICES, PRODUCTS & PPLICATIONS	Public Safety Entities Decide: Adopt, or Don't Adopt	Public Safety Entities ✓ Enterprise Users ✓ Individual Users	

September 28, 2016

Governor's Decision: Timeline



FirstNet

September 28, 2016



NPSTC

Lunch (on your own)

The member organizations of the National Public Safety Telecommunications Council are grateful to the Department of Homeland Security's Science and Technology Directorate, Office for Interoperability and Compatibility (OIC) and the National Protection and Programs Directorate, Office of Emergency Communications (OEC) Points of view or opinions expressed are those of the originators and do not necessarily represent the official position or policies of the U.S. Department of Homeland Security.



NPSTC

Topical Presentation

The member organizations of the National Public Safety Telecommunications Council are grateful to the Department of Homeland Security's Science and Technology Directorate, Office for Interoperability and Compatibility (OIC) and the National Protection and Programs Directorate, Office of Emergency Communications (OEC) Points of view or opinions expressed are those of the originators and do not necessarily represent the official position or policies of the U.S. Department of Homeland Security.



- Compliance Testing, LLC Michael Schafer, President
- Protecting Public Safety Use of GPS Greg Buchwald, Chief Technology Office Motorola Solutions, Inc., Engineer

Issues Providing "P25 Compliant" Radios To First Responders

Compliance Testing LLC

Michael Schafer, President

Michaels@ComplianceTesting.com

Chris Lougee- Director of New Business Chrisl@ComplianceTesting.com

NPSTC 2016

September 2016 - NPSTC Compliance Testing IIc

Why are we here? NPSTC:

- 1. Understands the industry needs and concerns
- 2. Got FCC to add P25 on 700 MHz Rules
- 3. Works with TIA developing basic tests
- 4. Knows the Importance of CAP to its members
- 5. Interoperability is key

NPSTC Members would benefit from:

More LMR equipment tested sooner
 More competitive pricing
 ISSI Tested
 CSSI Tested

First Responder Priorities

- Communication, Communication, Communication with all agencies at a disaster
- Access to new technologies readily available now
- 3. User-Friendly Equipment (plug & play)

Original P25 Objectives- via CAP

- 1. Interoperability
- 2. Pricing Competition in Procurements
- 3. Graceful Migration (Backward & Forward)
- 4. Spectrum Efficiency

LMR Manufacturer Priorities

- 1. Keep testing costs down
- 2. 52 weeks/yr access to all testing at one location
- Opportunity for small radio manufacturers to compete on a level playing field

Interoperability

1. TIA-102 suite of P25 Test standards

- 80+ Standards documents completed
- Interoperable digital Project 25 equipment

2. Compliance Assessment Program

- Improve confidence in purchasing
- P25 features and services offered comply with P25 standards
- Capable of interoperating across manufacturers
- Ability to communicate with all parties

3. Never more important – Terror Risks

New Technologies

1. New products trying to come to market...NOW!!!

- But Can't get proper P25 testing done
- New P25 features and services added sooner
- New options to chose from sooner
- 700 MHz PS spectrum available for P25 compliant radios

Plug and Play = Easier to implement!

Affordable = Best Value for end users

P25 CAP is Back

- 1. New DHS P25 CAP Advisory panel
- 2. DHS has appointed a new Program Manager
- 3. New APCO P25 program manager
- 4. NPSTC asks FCC to require CAP testing (700Mhz)
- 5. FCC issues R&O (Report & Order)
- 6. Increased demand for P25 compliance testing by industry and end users

P25 Issues

- 1. Radios must be tested to ensure P25 compliance
- 2. Can't get new technologies CAP tested, timely, affordably
- 3. Manufacturers can't bring new technologies to market
- 4. First responders can't deploy enhanced technology
- 5. How will ISSI CSSI testing be accomplished?

Who is best to do CAP Testing?

- 1. A Competitive Manufacturer?
- 2. An Independent Lab?
- 3. Key considerations
 - Cost effective, Timely
 - Impartiality Unbiased
 - Independent
 - Objective
 - Credible
 - Trustworthy

Competitor's Lab Issues

- 1. Can I get in, in time? So sorry, you missed the RFP date
- How comfortable are manufacturers testing at a competitor's lab?
- 3. Opens IP to the competitor
- "Product issues" exposed to competitor
- 5. Can a competitor really be objective / impartial?
- 6. Could testing delays cause missing a big RFP deadline?

Independent Lab Issues

- 1. No logical viable sustainable business model
- 2. Low volumes of testing cannot support the investment and staffing, maintenance
- 3. Start up costs too high
- Ongoing staffing, ISO audits, SME's, support, <u>all</u> very costly
- Cost of testing prohibitive to LMR manufacturers, <u>especially small ones</u>
- Loss of Small LMR co's to P25 costs

Multi-Site Manufacturer Labs vs. <u>One Stop Independent P25Lab</u>

- 1. P25 Testing must occur at 3 or more labs in 3 different locations at 3 different times
- 2. CAP ISSI never been done
 - Impractical to Impossible
 - Too difficult logistically
 - Too much cooperation & coordination required between competitors

US Public Safety Communications Investment ISSUES

- 1. Stated PSCR positions are...
 - "Protect your infrastructure investment through the intersection of the two technologies"
 - "Extend the life of your existing system while beginning to build the new."
- New First Responder technology has received over \$100M+ via spectrum sale
- Current LMR infrastructure in need of financial for appropriate P25 Testing. Est \$20-25mm

Solution - <u>One Stop Independent</u> P25 Lab

- 1. Independent=UNBIASED-IMPARTIAL
- 2. All LMR Testing under 1 roof, 1 trip
- 3. ISSI & CSSI testing available
- 4. Open all year for testing vs 2 weeks per year
- 5. Fully equipped & Staffed
- Accredited to ALL P25 Standards & FCC
- 7. Expected Start up Costs \$5-10M set up
- 8. \$2-3M / year operational expenses
- 9. \$4-5mm / yr to test all company's radios

Budget for P25 One Stop Independent Lab

	C	Current Test Volumes	Ехре	ected Test Volumes
Description		Low		High
Start up costs	\$	5,000,000	\$	10,000,000
Operational costs/yr	\$	1,000,000	\$	3,000,000
All testing /yr covered for LMR mfgs	\$	2,500,000	\$	5,000,000
5 year total	\$	22,500,000	\$	50,000,000
Avg Cost Yr	\$	4,500,000	\$	10,000,000

Current Status P25 - ISSUES?

- 1. New CABS just published 8/10/16
- 2. Previously "P25 Accredited" test labs ... expire 8-2017
- 3. Retesting of all radios to new standards by 8-2017
- 4. Labs must be re-accredited within 1 year to a new DHS Lab requirement ISO17025
- 5. Previously accredited labs may continue testing thru Deadline

Field issues force Consideration of Deeper understanding of Test ISSUES

- "Model Class" Test ~ "Test the Parent" and assume "similarfamily" models would also pass, would they really pass?
- 2. Firmware changes Ought they be tested?
- Theoretical vs Practical application "This ought to be ok, so we shouldn't need to test it" We are motivated (biased) to reduce not increase testing.
- Conformance Testing Not ready, but objective is easier plug & play" LMR implementations
- P25 Testing for LMR vendors could become prohibitively expensive to meet "plug & play" goal, especially smaller Co's

Potential Solution- Federal Funding

Solves all the issues:

- 1. New P25 Radios & equipment to First Responders sooner
- 2. Much easier to get through testing for LMR manufacturers
- No testing fees means, Small LMR manufacturers are not put out of business or out of P25 participation
- 4. Keeps Equipment Costs down for Cities Users
- 5. More testing aids "Plug and Play" objective
- Both Model Class & Firmware changes get tested

Requests of NPSTC

Send a letter of support to DHS
 Propose Federal Funding source suggestions


September 2016 - NPSTC Compliance Testing IIc

Questions? Compliance Testing LLC Michael Schafer, President Michaels@ComplianceTesting.com Chris Lougee Director of New Business Chrisl@ComplianceTesting.com

September 2016 - NPSTC Compliance Testing Ilc







The Genesis of L-Band Spectrum

Discussion, Analysis, and Cooperative Action Steps



131

Greg Buchwald DMTS Engineer CTO Organization Motorola Solutions, Inc



History of L-Band Spectrum Allocations

■1500 / 1600MHz Bands

- Primary Allocation: Mobile Satellite Service (MSS)
 - GPS 1575.42MHz +/- 10MHz; other GNSS systems
 - Radioastronomy ~1610MHz
 - Inmarsat, Iridium; etc.
- Weak Signal use-cases

2003

- FCC approves the use of <u>Auxiliary Terrestrial Component</u> (ATC) in the MSS spectral allocation bands; satellite component requirement removed
 - Action was essentially ignored by the industry
 - Allowed terrestrial power levels up to +72dBm EIRP / ~16kW
 - Protected 1559 1610MHz for GNSS (GPS) services

■2009/2010

- Next-Gen GPS-based aircraft assisted-landing system approved.
- Harbinger request approved (2010)
- GPS Industry awakens; realizes threat to currently-deployed GPS-based systems
- February, 2011: FCC reacts by temporarily withdrawing approval to deploy; orders Working Group formed to assess interference potential.





LightSquared Terrestrial Service Landscape in 2011

2.1. L-band ATC Frequency Plans GPS

Figure 1 describes the LightSquared's present ATC frequency plans by deployment phase. These plans are subject to coordination with other satellite operators and may change in the future. However, a change in the frequency plans would not change LightSquared's obligations to protect other services in adjacent bands, such as GPS.




Figure 1: Lightsquared Downlink LTE L-Band and GPS Band

133



Round 1 Testing; Industry-wide 2010-2012

•Lab testing of Motorola Solutions Infrastructure Equipment Began December 2010. Initial test results reported to FCC early March, 2011

•Test program expanded to include mobiles, portables, MDTs, PTP, PTMP, accessories and older infrastructure

•FCC Working Group formed

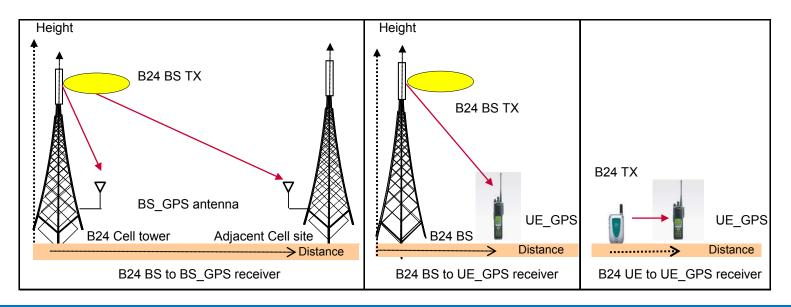
- Motorola Solutions:
 - Advisor status / participation on the Precision Timing and General Location and Navigation Sub-groups (FCC); daily calls 7 days a week for 6 weeks.
 - Chaired above-listed sub-groups for NPSTC (National Public Safety Telecommunications Council) including FCC response / filings
- •Live Sky Testing
 - Las Vegas, NV: May, 2011
- Additional WG lab testing
 - Alcatel Lucent: Late May, Early June, 2011
- •FCC WG report filed June 30, 2011
 - Comment period ended July 30, 2011
 - Reply Comment period ended August 15, 2011



Interference Scenarios

Two Interference Mechanisms


- 1) OOBE into GPS receiver can only be fixed at L.S. transmitter
 - LightSquared is added filtering to mitigate
- 2) GPS receiver blocking can only be fixed at receiver
 - Function of GPS receiver design and,
 - Distance between LightSquared Transmitter and Victim Receiver
 - Cross-Modulation Product-caused Interference.



NPSTC Presentation Washington, DC September, 2016



L-Band Interference Test Fixture







Lengthy Test Procedure.....

- Determine proper GPS level: -142dBm/2MHz at the receiver / DUT input.
- Increase interfering LTE signal until lock is lost. Reduce interferer level until lock is regained.
- Increase the interferer level by 10dB so that lock is lost.
- Reduce interferer level by 10dB; check receiver / DUT for reception and lock of at least 4 satellites within 60 seconds.
 - If lock is attained, record level.
 - If lock could not be attained, reduce interferer level by 1dB; recheck lock status.
 - Determines level at which the DUT recovers from a short term 10dB increase in the received elevel
- A total of four measurements were made within a line span of 10 minutes to determine the maximum allowable intervience level.
 - The worst case number case from out and the region interview levels were retained.
- Repeat at the and 16 hour in proceed after the initial measurement.
 - Compared to the DUT.
 - sts: path less between the passive, radiating antenna and the DUT antenna is measured

■ The above-lie to a terms are performed with a 10MHz BW LTE waveform (fc=1550MHz).

Calculate Denial of GPS Service Radius based on Free-space Path Loss (PLE = 2)

Denial of GPS Service radius based on 1kW EIRP (+60dBm)

NPSTC Presentation Washington, DC September, 2016



Primary Consequences of Interference

Base Station

- Simulcast Systems
 - Immediate alarm sent to dispatch or control office if tracked and locked satellites drops below 4
 - In as little as 4 hours or as much as 24 hours, site becomes disabled; taken off-line (lack of timing reference)
 - Lost timing accuracy
 - Alarm, system degradation, potential site deactivation
 - Collision avoidance, spectrum efficiency impacts...self-interference

Subscriber Units

- Reduction of location accuracy
 - Officer scenarios
 - Officer-down location: potential response time impact, etc.
 - Traffic stop location: important in escalated situation
 - Potential impact to location stamping of voice and video recording used for evidence
 - NPSTC: 10 15 meter accuracy required by most equipment contracts



Mitigation Methods Employed

- Redesign devices to utilize improved GPS chipsets, and
- Re-design the antenna to incorporate a narrowband filtering
 - Impact to sensitivity of GPS receiver due to additional insertion loss
 - Cost involved

offered

• Infrastructure Timing: Utilize High-rejection Antenna / LNA equipment now

Device LTE Level: Distance B Distance A Device LTE Level: Distance A Distance B -20dB Number RXInput Bore-sight Number **RXInput** Bore-sight -20dB -20dBm 155 meters 15.5 meters 950 meters 95 meters -36dBm l 1 km 2 -20.5dBm 160 meters 16 meters 16 110 meter -37dBm 3 -24dBm 40 meters 24 meter 25 meter 33 meter 17 -26.5dBm 4 --48.5dBm 4.1 km 10 meters 18 -24dBm 245 meters 24.5 meters 1.1 km 10 meter 90 meter 39 meters -28dBm -5 -37.5dBm 19 20 meters 6 -18 dBm 12 meters 20 110 meters 11 mete -18dBm 435 meter 7 -20dBm 55 meters 16 meters 21 -29dBm 43.5 meters 8 90 meters 19 meters 1375 meters 137.5 meter -22dBm 22 -39dBm 9 3.8 km 380 meters 680 meters 68 meters --47dBm -33dBm 49 meters 10 -35dBm 50 meter 35 meter 24 -30dBm 490 meter -8 <3 meter <3 meters 11 25 -38dBm +11.5dBm 26 +10.5dBm < 3 meters <3 meter 12 -35dBm 27 4.75 meters 13 -1.8dBm 1.9 meter +5dBm 28 meter 14 -2.2dBm) mete 0 mete +4dBm 3 mete APX6000 UHF (w/SAW High Rejection Infrastructure

Containment of the problem and designing for the anticipated deployment environment is critical to meeting the needs and expectations of public safety and the industry.



June, 2014 FCC Workshop on GPS... Signals Action on L-Band Spectrum

Home / News & Events / Events /

Workshop on GPS Protection and Receiver Performance



JUN
20
20
2014

Workshop on GPS Protection and Receiver Performance 9:00 am - 5:00 pm EDT commission Meeting Room, FCC Headquarters, 445 12th Street, S.W., Washington, D.C.

Begin to consider the impact to GPS from high power terrestrial signals in L-band spectrum once again; reach out to influence deployment criteria and regulatory environment

Workshop on GPS Protection and Receiver Performance

Motorola Solutions, Inc. Greg Buchwald

June 20th, 2014









Renewed L-band Emphasis by LightSquared in 2015....

Revised LightSquared band-plan; Roll-out

- Downlink:
 - The "Upper" band (~1545 1555MHz) will not initially be deployed
 - "Lower" band (~1525 1535MHz) will be rolled out as a 10MHz LTE downlink channel
- Uplink:
 - 10MHz LTE profile; $\rm f_c$ between 1628 and 1631MHz; 1670 1680MHz
 - Standard LTE uplink power profile: +23dBm
 - Mid-band ~1551MHz allocation still in long term plan; doubtful it will ever succeed.





Renewed Testing; New Era of Increased Cooperation and Industry Input

- Cooperative approach from Ligado (LightSquared)
 - Roberson and Associates retained to perform all tests
 - R/A reached out to NPSTC for input on test procedures and regulatory perspective
 - Ligado reached agreements with John Deere, other GPS manufacturers – again, extensive cooperation
 - NPSTC met multiple times face-to-face with R/A; inputs always openly taken and acted upon
 - Strongly Influenced Test Procedures
 - Measurement of re-acquisition of GPS signal methods,
 - Power Flux Density (on ground); PSD levels,

142

Several other concerns



NPSTC Actions and Initial Filing Q2/3/4 2015

Comments re: Ex Parte presentation in IB Docket 12-340; SAT-MOD-2010118-00239, 2012-0928-00160, 20120928-0161, 20121001-00872 filed 25 August, 2015

GPS Sensitivity Measurement Plan; revised

On August 11, 2015, I met with Roberson and Associates at their Schaumburg office at the request of Stu Overby on behalf of NPSTC. Stu Overby was present. At that time, we discussed issues identified within the then-current test plan proposed by Roberson and Associates. In the ensuing time since that meeting, a revised test plan was presented to the Commission by LightSquared through their Council, Gerald Waldron of Covington and Burling.

Stu Overby asked that I review the revised document and comment on the revised test plan. My comments follow:

In general, the test plan accurately reflects the interests of the Public Safety community including NPSTC and its membership. There remain a small number of issues that require clarification and / or revision. These will be addressed by page number in the revised (25 August, 2015) test plan presented to the Commission.

On Page 4: There remain only two identified public safety devices that will be tested (as opposed to multiple additional items in the 2011 time frame testing): The MSI APX7000 subscriber device and the MW810 Mobile Data Terminal. MSI feels that these two devices sufficiently represent products currently in production and offered for sale to the Public Safety community. It would be better if these devices were called out in a separate category, or at a minimum, a footnote identify these as devices that are utilized for public safety / critical life safety applications. Categorizing them with "general location and navigation devices" suppresses the criticality of accuracy and reliability of such devices: Data recorded by these devices may be utilized for evidentiary purposes, is critical to fast response in the case of officer down and other life / safety issues, and for accurate response of limited resources through dispatch. The importance of GPS data in these use-cases must not be lost or reduced. MSI also notes that certain other law enforcement devices which are not manufactured by MSI but of critical importance to the law enforcement community seem to not be represented in the test plan. These include devices such as "ankle bracelet" tracking devices for those held on house arrest and limited release. Also, vehicular tracking devices, utilized for surveillance purposes, should also be included in the test plan. NPSTC should consider whether these devices should be added to the list for completeness and to insure that proper coverage is included. We also note that timing reference signal devices, such as those manufactured by Trak, are not represented in the Timing portion of the test plan; however, the devices listed adequately



September 9, 2015

Marlene H. Dortch Secretary Federal Communications Commission 445 12th Street, S.W. Washington, DC 20554

Re: IB Docket No. 12-340

Dear Ms. Dortch:

The National Public Safety Telecommunications Council (NPSTC) is a federation of public safety organizations whose mission is to improve public safety communications and interoperability through collaborative leadership. NPSTC pursues the role of resource and advocate for public safety organizations in the United States on matters relating to public safety telecommunications. Accordingly, NPSTC provides guidance on issues that can either negatively impact or benefit the operation of public safety communications.

On June 24, 2015 through its legal counsel, LightSquared, LLC submitted notice of an ex parte presentation made to Commission officials by its engineering consultant Roberson and Associates. The LightSquared filing addressed "an initial perspective on testing of the compatibility of terrestrial broadband and GPS."1 LightSquared subsequently submitted a revised test plan on July 15, 2015. The ex parte statement that accompanied this revised plan noted "...we hereby renew the request for such comments and critiques and hope to receive feedback within the next week, since testing is anticipated to

NPSTC Presentation Washington, DC September, 2016



Summary

•NPSTC has remained vigilant on the issue of GPS protection

 It remains the industry-wide advocate of GPS protection for the Public Safety Community.

Terrestrial use of L-band will most likely occur

- The spectrum is far too valuable to allow it to lie fallow,
- MSS services have proved to be useful in rural areas while urban areas can best utilize the spectrum for terrestrial use-cases,
- The FCC is under tremendous pressure to open additional spectrum for broadband.

Spirit of Cooperation

- LightSquared was selectively cooperative in the 2011/2012 time frame,
- The re-organized LightSquared, now Ligado, is attempting to cooperate industry-wide this time around: 2015/16,
- Involvement of third party consultants that have interest in opening spectrum yet protection of incumbents and adjacent service users such as Roberson and Associates demonstrate their desire to find a fully workable solution.

We must all remain vigilant - trust but verify. NPSTC and its partners in this activity have public safety's best interest in mind.

NPSTC Presentation

Washington, DC September, 2016



Additional Slides for Discussion and Q/A



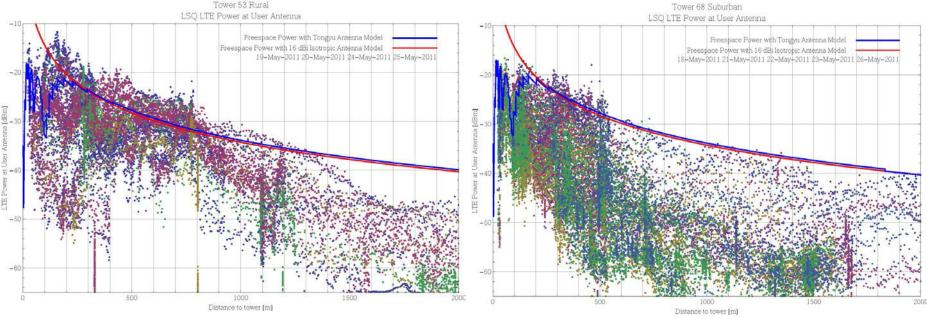


Live Sky Testing: Las Vegas, NV

Early Subscriber Denial of Service radius ~185 meters

MDT Denial of Service Radius ~610 meters

Improved Denial of Service radius ~25 meters (slant distance ~65 meters)



Received signal levels exceeded free space models in conjunction with published antenna power gain and pattern information in many cases. This is primarily due to efficient close-in reflecting objects (building, etc.) and "bounce" off the road causing constructive interference.

146

From the Working Group FCC filing June 30, 2011; combined data from 5 companies p

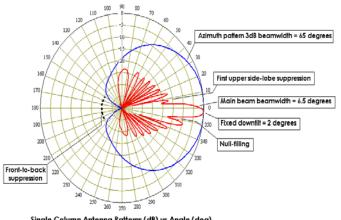
MOTOROLA

NPSTC Presentation Washington, DC September, 2016

Interference Distance Calculations

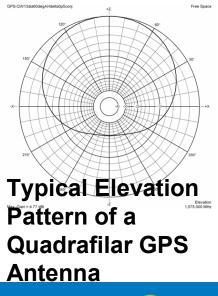
Freespace Path Loss, FSPL is defined as:

- FSPL(dB)= 20log(d)+20log(fMHz) 27.55; where d is in meters
- FSPL(dB)=20log(d)+36.25 @ 1550MHz
- "Distance A" represents the LOS (Line of Sight) Denial of GPS Service radius assuming FSPL (Path Loss Exponent, PLE=2)
- "Distance B" represents the LOS Denial of GPS Service radius assuming an additional 20dB path loss (PLE=2) due to the elevation pattern of the L-Band base station antenna as well as the elevation pattern of GPS antenna
 - Pattern loss can vary from <12dB to >25dB depending upon deployment; 20dB is a typical value.
- Non-LOS path loss will be higher (ex: Base station to subscriber unit) in many instances. The PLE can vary from <2.8 to >3.6 for concerned range of separation distance.
 - Example: A PLE of 3.3 will reduce the denial of service radius from 3600 meters to 145 meters
 - However, many services and deployment scenarios will endure LOS interference conditions



Single Column Antenna Patterns (dB) vs Angle (deg) Elevation Pattern (red trace) Azimuth Pattern (blue trace)

PCS Antenna Pattern Exampl



147

Lead Paragraph of FAA Letter to NTIA From the FAA Introducing Their Report on LightSquared Impact Upon GPS



Office of the Administrator

800 Independence Ave., S.W. Washington, D.C. 20591

of Transportation Federal Aviation Administration

JAN 27 2012

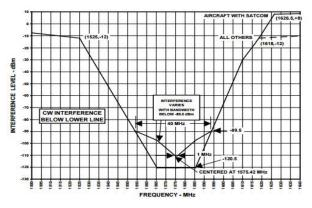
The Honorable Lawrence E. Strickling Administrator National Telecommunications and Information Administration U.S. Department of Commerce 1401 Constitution Avenue, NW. Washington, DC 20230

Dear Mr. Strickling:

In June 2011, RTCA completed an assessment of the potential interference to certified aviation receivers resulting from the planned LightSquared long-term evolution (LTE) 4G network (RTCA, Assessment of the LightSquared Ancillary Terrestrial Component Radio Frequency Interference Impact on GNSS L1 Band Airborne Receiver Operation, RTCA/DO-327, June 3, 2011). This report concluded that their planned operation of the upper 10 MHz LightSquared channel would cause significant interference to GPS and should not be allowed. However, this report was inconclusive on the use of only the lower 10 MHz LightSquared channel, and the report recommended further study.

Section of FAA Report Discussing the Internationally-Harmonized Rejection Requirements for Adjacent Band Emissions Operating Near GPS Spectrum Allocations

The passband for this equipment is from 1565.42 MHz to 1585.42 MHz. Adjacent-band rejection requirements are specified for continuous waveform (CW) RFI below and above the GPS band, and all equipment is designed and tested to ensure that these requirements are met. The complete requirements are defined in Appendix C, RTCA/DO-229, which was first published in 1996. The same requirements are harmonized internationally (ICAO SARPs Annex 10 Volume I, paragraph 3.7.4) since 2001. For convenience, the CW filter rejection curve is shown in Figure 1-1. The adjacent-band rejection is enabled by filtering in the antenna and the receiver. As an example, for a CW signal at 1531 MHz 92.4 dB of rejection is designed into the aviation standards.



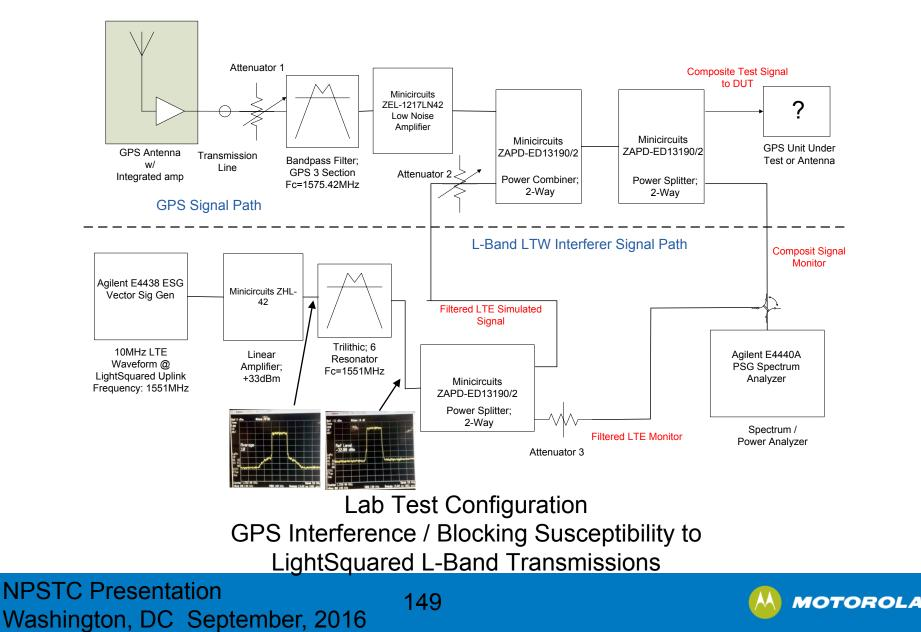


The curve only specifies rejection of CW interference. Results from testing a limited number of certified receivers has indicated that tolerable interference levels are nearly equivalent for CW and a 10 MHz broadband noise signal centered at 1531 MHz. The

NPSTC Presentation Washington, DC September, 2016



Laboratory Test Configuration





NPSTC

Interoperability Committee

John Lenihan, Chair Jason Matthews, Vice Chair

Encryption Task Force

John Lenihan, Interoperability Chair



- FCC rule issued in April mandates use of analog FM for mobiles/portables on FCC-designated interoperability channels in the VHF, UHF and 800 MHz Band.
 - This rule establishes analog as the required method of communication on designated interoperability channels.
 - This rule effectively prohibits use of digital encryption on designated nationwide interoperability (I/O) channels, including Calling and Tactical channels.



Encryption Task Force



- Encryption:
 - Encryption is allowed on some nationwide channels (ex: VLAW31).
 - Encryption is allowed on all 700 MHz I/O channels (other than the two 700 MHz Calling Channels).
 - Encryption is allowed on all local, regional and statewide I/O channels (based on established policy).





- Task Force is finalizing an outreach document which will educate public safety agencies on the analog mandate and the impact to interoperability and encryption.
 - The document will include a listing of FCC approved nationwide interoperability channels that are affected by this rule.
- The outreach document will flow through the Interoperability Committee before reaching the Governing Board for consideration in November.



Paul Patrick, Chair



- Completed outreach document to encourage EMS agencies to join statewide FirstNet planning efforts.
 - Document approved by Governing Board on September 15th.
 - Designed for use by SWICs and SPOCs to get more EMS participation.
 - Thanks for Kevin McGinnis and Paul Patrick for organizing the final document based on input from the EMS Working Group.



Ten Reasons YOU Need to Be Engaged with FirstNet

FirstNet is building a Nationwide Public Safety Broadband Network. EMS stakeholders are necessary to help define prehospital broadband capabilities. *Are you at the table?*



- GPS enabled medical alarms
 - Wearable medical alarms which activate while patients are away from home.
 - Devices have a sensor that can detect a fall and will automatically transmit an alert to the company's call center.

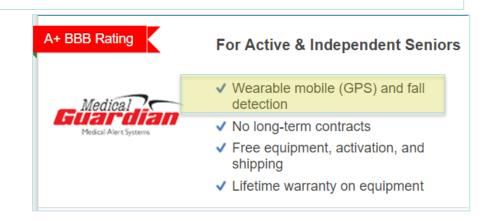




Top 10 Best Medical Alert Systems of 2016

With a GPS medical alert system, if you're unable to communicate, the operator automatically assumes that you're in need of medical help and contacts your local emergency personnel with your GPS coordinates. The response time is much faster.

These devices are able to determine when you've experienced a fall and can automatically contact the monitoring center without requiring you to press any buttons. In most cases, fall detection requires an upgrade and isn't included in the base unit.





- GPS enabled medical alarms
 - EMS agencies are getting calls to respond to GPS locations with no patient contact.
 - Other medical sensors are also being created which will impact public safety, including heart and glucose monitors connected with the patient's smart phone.
 - How are medical sensor calls managed when there is no patient contact or verification of an emergency?
 - Does EMS respond?
 - Does law enforcement respond?
 - Is the call treated like a 911 hang up?



- GPS enabled medical alarms
 - Working Group is gathering information from vendors.
 - Attempting to identify key market areas.
 - Invite a representative to discuss their solution, verification, false alarm rates, etc.
 - Making contact with public safety agencies in the market areas to determine their experience.
 - Create an outreach document educating agencies on the emergence of these devices.



- Monitoring pre-hospital video by EMS personnel.
 - EMS Telemedicine Report published in 2015.
 - Continue to monitor video use by EMS agencies.
 - Scheduling follow up from agencies with pilot projects.



NPSTC

Cross Border Working Group

John Lenihan, IO Committee Chair

Cross Border Working Group



- Regulatory Update on Cross Border Base Stations
 - FCC and Canada released guidance on cross border base station placement on June 30th.
 - NPSTC has conducted outreach activities to educate public safety agencies along the border.
 - CITIG has also been publishing information for Canadian public safety agencies.
 - NPSTC and the FCC are planning a webinar on October 17th.



Cross Border Working Group

- Cross Border 911 data sharing
 - How does a U.S. PSAP access
 Canadian customer cellular
 account information?
 - How does a U.S. PSAP obtain GPS coordinates from a Canadian cell phone carrier during a border emergency?
 - Creating outreach report. U.S.
 component has been completed,
 Canadian component in progress.
 - Provides guidance to PSAP's on how to access information in an emergency.







Cross Border Working Group

- Cross Border 911 Call Routing
 - Mexico is currently implementing 911 to replace their "006" emergency line.
 - The State of Texas has identified problems with 911 calls from Mexico being routed to their PSAPs.
 - US Citizens in Mexico are dialing 911 and reaching Texas PSAPs.
 - Mexican citizens in Mexico are dialing 911 and reaching Texas PSAPs.
 - Mexico reports 911 callers in Texas are reaching their PSAPs.
 - Texas is working with US and Mexico wireless carriers to address routing.









- Other Working Group activity:
 - Emergency Vehicle Border Crossing Best Practices
 - Report on strategies for expedited border crossings to assist fire and EMS agencies whose units transit the U.S./Canadian border.
 - Working with OEC Regional Coordinators to identify issues and solutions.
 - Monitoring the planning for CAUSE IV experiment scheduled for 2017.
 - Examining the impact of the FCC's railroad police interoperability order and whether Canada has a similar rule.




Radio IO Best Practices Working Group

John Lenihan, IO Committee Chair



Radio IO Best Practices Working Group

- This group reviews after-action reports following major incidents and creates best practice recommendations to ensure successful operations.
- The following Best Practice Statements are nearing completion and will be routed to the full I/O Committee for review:
 - 1. Radio Channel Naming
 - 2. Training on use of I/O systems and equipment
 - 3. Change Management Process involving I/O systems
 - 4. Infrastructure Management for I/O networks







Award Presentation and Break



- Participants Award Sponsored by NASEMSO
- Leadership Award Sponsored by NASEMSO
- Hertz Award Sponsored by APCO International
- Atkinson Technical Award Sponsored by Jeff Bratcher
- Life Time Achievement Sponsored by NENA
- Chairman's Award Sponsored by Ralph Haller
- Richard DeMello Award Sponsored by IMSA



NPSTC

Organizations Update



TIA Update NPSTC

Jim Holthaus Chair, Private Radio Section (PRS) Telecommunications Industry Association

> Vice President RELM Wireless

Who is TIA?

- Trade association
- Global information and communications technology (ICT) industry
 - Standards development
 - Policy initiatives
 - Business opportunities
 - Market intelligence
 - Networking events.
- Hundreds of member companies

TIA "Technology & Standards"

- Accredited by the American National Standards Institute (ANSI)
 - Develop voluntary, consensus-based industry standards
- 12 engineering committees

TR-8 "Mobile and Personal Private Radio Standards"

Formulation of TIA-102 Series standards for Project 25

TR-8 Standards Activity

Completed in 2016:

• General

TIA-102 Documentation Suite Revision C reflects TR8 progress since the last publication (2012), including new TIA publications, improved graphics, and addresses miscellaneous errata identified.

Air Interfaces

A revision to the FDMA, TDMA and Analog Air Interface Performance Measurement Method Standards *ensure that harmonics present in Class D amplifiers do not interfere with various audio measurements.*

Revisions of the FDMA Conventional Conformance test update the list of reference documents, make general terminology clarifications and provided clarifications on test result expectations without modifying or adding any tests.

Broadband

A revision of TSB-88.2-E (Wireless Communications Systems – Performance in Noise and Interference Limited Situations – Part 2: Propagation and Noise) adds information associated with Broadband Air Interface Propagation and Noise modeling.

TR-8 Standards Activity

Work in Progress:

• Security

Link Layer Éncryption will provide improved Security for all air interfaces of P25, protects control channel control messages, and hides group and individual IDs.

An addendum to the Key Fill Interface standard will enable Key Fill Device (KVL) interface to a KMF, an Authentication Facility and another Key Fill Device

• Wireline Interfaces An addendum to the ISSI Messages and Procedures Standard corrects several errata that have been noted since the last publication.

A revision to the Fixed Station Interface Standard adds additional capabilities the most significant of which is Packet Data.

Group and Individual Regrouping for the Trunking ISSI/CSSI Standard will enable dispatch equipment connected to Trunking Infrastructures via the ISSI/CSSI to control both group and individual regrouping services.

TR-8 Standards Activity

Work in Progress(Continued):

Air Interfaces

A revision to the FDMA Common Air Interface addresses errata that have been collected since the last publication.

A revision to the Trunking Interoperability Test merges the FDMA and TDMA material and address an error in a call pre-emption test procedure.

A new standard for a TDMA Control Channel provides the messages and procedures for operating a 12.5 kHz channel with 2 TDMA slots where either or both may service Control Channel traffic.

An addendum for additional Emergency Alarm expands the existing emergency alarm request message to indicate that the emergency alarm request has been generated by conditions other than depression of the emergency alarm button.

• Broadband

Additions to TSB-88 are in progress. These additions will create recommendations for Broadband Data System coverage modeling and verification.

TIA "Policy"

- Participate in policy decisions
 - Impact the communications industry
- Regulatory issues
 - Affect member companies
- Events, Publications and Filings
- Committees and Working Groups

Wireless Communications Division (WCD)

Private Radio Section (PRS)

Current Activities

Policy

- Drafting a response to FCC's Order on Reconsideration seeking comments on adoption of the 15 recommended feature sets and capabilities proposed by the P25 CAP AP
- Response reinforces TIA's support of P25 CAP and seeks to resolve ambiguities in proposed testing and focus requirements to features necessary for interoperability
- TIA Plans to share this response with NPSTC prior to submittal to the Commission.

Contact Information

Jim Holthaus Chair, Private Radio Section (PRS)

Vice President-P25 Solutions RELM Wireless jholthaus@relm.com





NPSTC Strategic Plan

Lloyd Mitchell, Executive Committee Task Force Chair Scott Bryant, Scott Bryant and Associates

Strategic Plan Discussion



- Participant Survey
- Governing Board Member Interviews
- Strategic Planning and Decision Making Session

Participant Survey



- Designed to solicit feedback and input on:
 - Quality of NPSTC products and services
 - Overall satisfaction with NPSTC
 - Willingness to recommend NPSTC to others
 - NPSTC strengths
 - NPSTC challenges or issue areas
 - Changes to improve effectiveness
 - Organizations participating
- Survey will be web-based with email invitations
- Responses will be confidential
- Responses will be compiled and a report developed



Governing Board Member Perspectives

- Each Governing Board Member and Alternate will be interviewed over the telephone
- Interview topics include:
 - Key Accomplishments over the past five year
 - Current strengths? (What is working well?)
 - Key challenges (What is not working well?)
 - Future focus (Ideal future visions / future state?)
 - Primary challenges or barriers future visions / future states
 - Most effective strategies / key strategic initiatives
- Results will be compiled and a report developed
- Interviews can include "off the record" information if needed



- Planned for January Governing Board Meeting
- Review and discuss participant survey results
- Review and discuss Governing Board Member interview results
 - Key NPSTC accomplishments
 - Current NPSTC strengths
 - Current NPSTC challenges
 - Future Focus and Priorities
 - Effective Strategies / Key Strategic Initiatives
- Update NPSTC Strategic Plan roadmap / gameboard





Executive Level IV Session



- LEVEL IV
 - NPSTC Chair
 - NPSTC Vice Chairs
 - NPSTC Executive Director
 - NPSTC Deputy Executive Director
 - Committee Chairs
 - Committee Vice Chairs
 - Voting Organization Representatives and Alternates
 - Associate Representatives





NPSTC Member Organization Orientation

Marilyn Ward, Executive Director September 28, 2016





Recess